



The case for space environmentalism

Andy Lawrence^{1⊠}, Meredith L. Rawls^{©2}, Moriba Jah^{3,4}, Aaron Boley⁵, Federico Di Vruno^{®6}, Simon Garrington⁷, Michael Kramer^{8,9}, Samantha Lawler¹⁰, James Lowenthal¹¹, Jonathan McDowell^{®12} and Mark McCaughrean¹³

The shell bound by the Karman line at a height of ~80-100 km above the Earth's surface and geosynchronous orbit at ~36,000 km is defined as the orbital space surrounding the Earth. It is within this region, and especially in low Earth orbit, where environmental issues are becoming urgent because of the rapid growth of the anthropogenic space object population, including satellite 'mega-constellations'. In this Perspective, we summarize the case for considering the orbital space around the Earth as an additional ecosystem, subject to the same care and concerns, and the same broad regulations as the oceans and the atmosphere, for example. We rely on the orbital space environment by looking through it, as well as by working within it. Hence, we should consider damage to professional astronomy, public stargazing, and the cultural importance of the sky, as well as the sustainability of commercial, civic, and military activity in space. Damage to the orbital space environment has problematic features in common with other types of environmental issue. First, the observed and predicted damage is incremental and complex, with many contributors. Second, whether or not space is formally and legally seen as a global commons, the growing commercial exploitation of what may seem to be a 'free' resource is in fact externalizing the true costs.

his Perspective has its origin in an Amicus Brief¹ submitted to the US Court of Appeal in August 2021, in support of an appeal made by several organizations against a specific order made by the US Federal Communications Commission. That order granted licence amendments for SpaceX Starlink satellites. As we write, the appeal process is still underway, but all submissions to the Court have been made, so it is appropriate to make the material public. Since constructing the Amicus Brief, similar, very general environmental arguments have been made in an article by L. Miraux².

Anthropogenic space objects

In late 2018, there were around 2,000 active satellites. SpaceX launches have already almost doubled the number of active satellites over the past two years, nearly all of which are in low Earth orbit (see definitions in Box 1). From the published proposals of various companies and states, it seems likely that there will be a population of 100,000 or more by the end of the decade^{3,4}, and a recent filing with the International Telecommunication Union requests 327,000 satellites in a single project⁵. The growth of all tracked anthropogenic space objects (ASOs) is shown in Fig. 1.

Historically, telecommunications satellites were typically placed into geosynchronous orbit (GSO). The new satellite constellations, however, are in LEO—partly to minimize the latency (signal delay time), but also to reduce the cost to launch and ensure rapid decay of failed satellites. Because LEO satellites can access only a small portion of the Earth, many more satellites are needed to achieve the equivalent GSO global coverage. The impact of such large constellations has caused considerable disquiet in the astronomical community and much work has been undertaken to mitigate the deleterious effects^{3,6–11}.

Of the many thousands of satellites that have been launched over the years, most have re-entered, exploded, or continue to orbit the Earth as derelicts, along with other leftover rocket parts. (Fig. 1). At LEO a realistic lifespan is about 5 years, so constellation operators will continuously need to replace satellites. This will require frequent launches and deliberate de-orbiting, leading to a constant turnover within LEO, and the risk of more derelicts from failed satellites. Over the years, various processes have led to an ASO population of small pieces of space debris. Down to a size of roughly 10 cm, these can be tracked with telescopes or radar on Earth; there are 22,436 such pieces in The General Catalog of Artificial Space Objects.¹²

In Fig. 2 we illustrate the distribution in height and space of the entire tracked ASO population, divided into categories. In Fig. 3 we show the distribution of a subset of the tracked ASO population in angular momentum space. These two visualizations make the point that ASOs are not distributed at random, but are clustered into orbital shells or highways. Below the size of the tracked objects, the global community hypothesizes that many untrackable ASOs, possibly as many as 130 million in total¹³, may exist. In orbit, typical relative velocities are so high (~10–15 km s⁻¹) that even small pieces of debris can cause considerable damage if they collide with something else in orbit (as an analogy, bullets are small but cause significant damage due to their kinetic energy) and create a growing risk for satellites.

Over the years, some non-binding guidelines have emerged to try to minimize the proliferation of debris, such as the Inter-Agency Space Debris Coordination Committee (IADC) Space Debris Mitigation Guidelines⁴⁷ and the United Nations Committee on the Peaceful Uses of Outer Space (COPUOS) LTS guidelines⁴⁸. NASA

¹Institute for Astronomy, School of Physics and Astronomy, Scottish Universities Physics Alliance (SUPA), University of Edinburgh, Edinburgh, UK.

²Department of Astronomy / DiRAC / Vera C. Rubin Observatory, University of Washington, Seattle, WA, USA. ³Aerospace Engineering & Engineering Mechanics, The University of Texas at Austin, Austin, TX, USA. ⁴Privateer Space Inc., Maui, HI, USA. ⁵Department of Physics and Astronomy, University of British Columbia, Vancouver, British Columbia, Canada. ⁶SKA Observatory, Jodrell Bank, Manchester, UK. ⁷Jodrell Bank Observatory, University of Manchester, Manchester, UK. ⁸Max-Planck-Institut für Radioastronomie, Bonn, Germany. ⁹Jodrell Bank Centre for Astrophysics, University of Manchester, UK. ¹⁰Campion College and the Department of Physics, University of Regina, Regina, Canada. ¹¹Smith College, Northampton, MA, USA. ¹²Center for Astrophysics, Harvard and Smithsonian, Cambridge, MA, USA. ¹³European Space Agency, Noordwijk, The Netherlands. ¹²e-mail: al@roe.ac.uk

Box 1 | Orbital space and its regions

Most anthropogenic space activity takes place between altitudes of 100 km to 36,000 km. For the purposes of this Perspective, we refer to this as 'near-Earth orbital space', traditionally classified into three broad regions.

Low Earth orbit (LEO) is generally understood to be at altitudes of $100-2,000\,\mathrm{km}$, with many anthropogenic space objects (ASOs) orbiting at around 500 km. LEO has traditionally been dominated by scientific, Earth observation, and military missions, with some communications systems. The orbital period at these altitudes is around $90-120\,\mathrm{min}$, and so, seen from Earth, any one satellite moves across the entire sky in a few minutes. Orbits in this region decay due to atmospheric drag, but the timescale varies significantly from a few months at the lowest altitudes to hundreds of years above $\sim 1,200\,\mathrm{km}$.

Medium Earth orbit (MEO) is at altitudes of around 20,000 km, within a broad range. This is the regime of global navigation satellite systems such as the US Global Positioning System (GPS), the Russian Global Navigation Satellite System (GLONASS), and the European Galileo system, but also recently of some internet communications systems such as the 'Other Three Billion' or O3B system. Satellites in MEO take around 12h to orbit the Earth, and each satellite can communicate with a fairly large portion of the Earth's surface. From the perspective of a person on Earth, a spacecraft in MEO will move across the sky much more slowly, and remain in the field of view for an hour.

Geosynchronous orbit (GSO) is at an altitude of 35,786 km above mean sea level, where the orbital period is matched to Earth's rotation rate about its spin axis. From the perspective of a person on Earth, a spacecraft in GSO will appear as a stationary point source in the sky. Satellites in GSO can be seen from a large fraction of the Earth's surface. This orbit is traditionally where communications satellites have been placed, including those providing internet or phone services to remote locations. It takes a minimum of 0.24s to send a signal from Earth to a satellite in GSO and back. GSO, in a limited range of orbital inclinations, has long been overcrowded and international regulations restrict its use. With large constellations, we are heading towards similar overcrowding in LEO.

(National Aeronautics and Space Administration) guidelines¹⁴ state that during the active life of satellites, operators should manoeuvre them to avoid collision; and at the end of spacecraft life, it is expected that a spacecraft will either be moved to a higher storage orbit in the GSO case, or left in a lower orbit where it will decay due to atmospheric drag within 25 years.

Orbital space and the sky as environments

The meaning of environment. The Oxford English Dictionary defines environment first as "the surroundings or conditions in which a person, animal, or plant lives or operates". Humans have carried out activities in outer space since 1957, and we have reached a point where these can have deleterious impacts both in space and on Earth's surface. There is therefore a strong case for extending the concept of environment to orbital space, between 100 km and 36,000 km. The Outer Space Treaty of 1967¹⁵ and the Liability Convention of 1972¹⁶ set out general principles consistent with this idea, and the LTS guidelines explicitly note that Earth orbit is an environment worth preserving. Definitions of ecosystems could allow space to be included¹⁷.

The radio interference environment. Satellites communicate with ground stations by radio signals. There is a legal obligation for many

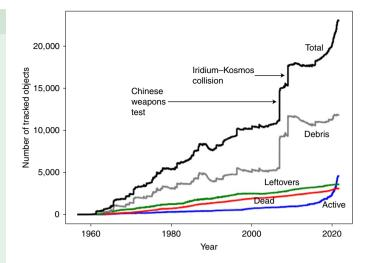


Fig. 1 | The growth of all tracked objects in space over time. Updated version of the plot from ref. ³. Here 'dead' refers to entire derelict satellites, 'leftovers' refers to parts such as rocket stages and so on, and 'debris' refers to material resulting from fragmentations, explosions and collisions. Data extracted from the General Catalog of Artificial Space Objects¹².

bodies, such as the US Federal Communications Commission at the national level, and the International Telecommunications Union internationally, to ensure that the activities of operators (including radio astronomers) do not interfere with each other. In this framework, orbital space, and the activities that involve looking through it, are already implicitly considered 'environment'.

The optical sky as an environment. We can use the same approach/ framework for the optical/infrared sky. It is not necessary to be in space to be interacting with it. The sky constitutes the working environment for astronomy and stargazing, and this inescapably includes orbital space: it can be argued that astronomers carry out space activities in the sense conveyed in Articles IX and XI of the Outer Space Treaty of 1967¹⁵. The sky environment also has important cultural significance and has inspired strong traditions around the world since the beginning of human history, such as Maori New Year being associated with the heliacal rising of the Pleiades, or Indigenous Polynesian's star-based navigation¹⁸.

Orbital space as an environment. Within orbital space itself, the Outer Space Treaty¹⁵ and Liability Convention¹⁶ recognize that the activities of each operator have potential consequences for other operators. However, there is a growing sense worldwide that we should be explicitly considering the sustainability of space activities, and considering orbital space as an environment. For example, the recent G7 summit issued a statement on space sustainability¹⁹ and the World Economic Forum has partnered with the European Space Agency and the University of Texas at Austin, amongst others, to develop a Space Sustainability Rating²⁰. Establishing the principle that space activities are subject to environmental laws such as the US National Environmental Policy Act (NEPA) would be a key step in translating such international good wishes into concrete action.

Many human activities have a locally constrained environmental impact. Most space activities are, however, inherently global. A satellite may launch from California, USA, but an hour later it is flying over France. Conversely, a Chinese or Russian system will soon appear in the sky over the United States. A coordinated international approach is therefore crucial, but this has to start with each sovereign state recognizing its global responsibility. Again, there is a close similarity with other environmental issues such as climate change, or plastics in the ocean.

PERSPECTIVE NATURE ASTRONOMY

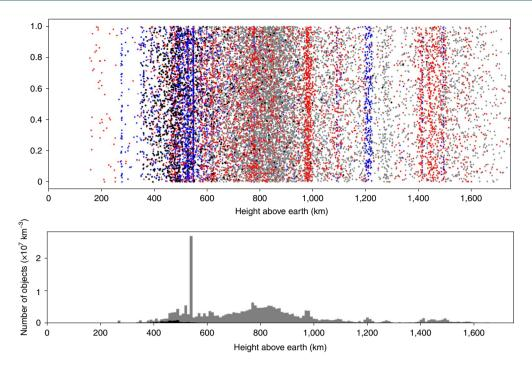


Fig. 2 | Visualization of the currently tracked objects in LEO. Top, the *y* axis is simply a random number between 0 and 1, to stretch the points out in two dimensions for clarity. It could be thought of as an artificial azimuth. Blue dots are active satellites; red dots are 'leftovers' such as derelict satellites, rocket bodies and other large parts; grey dots are other debris, down to a scale of approximately 10 cm. Black dots are simulated debris from the recent destruction of Kosmos 1408 by a Russian weapon test, simulated by H.G. Lewis (personal communication). The other data points are from the General Catalog of Artificial Space Objects¹². Bottom, the number of objects in LEO. The grey bars represent all tracked objects; black bars represent the simulated Kosmos 1408 objects. Height is the average of apogee and perigee, relative to a mean Earth radius of 6,378 km.

Cumulative effects and emergent behaviour. The incremental impact of any single proposal for a satellite constellation may be relatively modest, but if all such proposals are allowed because their individual impact is deemed to be modest, the cumulative effect could nevertheless be extremely serious. Furthermore, because of complex interdependencies, the emergent behaviour is not a simple addition and is extremely hard to predict. This is also the case in other environmental issues, such as climate change, and it is widely accepted that environmental assessments need to carefully account for such emergent behaviour. Similar principles should apply to orbital space. Much like other ecosystems, orbital space has a finite 'carrying capacity' for traffic. This limit has yet to be globally defined, but it should be evident that if everyone freely populates orbital space without a jointly managed system, this orbital carrying capacity is likely to become saturated, making specific orbital highways useless for the safe conduct of space operations and activities. In fact, we should be motivated to define a Space Traffic Footprint, as a Carbon Footprint analogue, that should be loosely interpreted as the burden that any ASO poses on the safety and sustainability of any other ASO and the environment itself.

To illustrate the potential damage, throughout this Perspective we frequently use a simplified and standardized potential 2030-era population of 100,000 objects at an altitude of 600 km. A full environmental assessment would of course use a much more sophisticated approach.

Impact on astronomy

In considering the impact of satellites on astronomical observations, we have to bear in mind that individual sources of light pollution may be billions or even trillions of times brighter than the objects that astronomers study, and that many of the most scientifically important observations concern unrepeatable time-sensitive or transient events—such as the detection of near-Earth objects, supernovae or fast radio bursts.

Optical astronomy. ASOs can be seen from Earth because they reflect sunlight. Their brightness depends on numerous factors, such as the size of the satellite, its reflective properties, its height above the Earth and its orientation. As satellites move across the field of view of an astronomical exposure they leave streaks across the image (Fig. 4). For damage already caused by satellites in 2021, see refs. ^{6–8,21} and references therein. To grasp the likely impact in the near future, consider our simplified 2030-era LEO satellite population of 100,000 satellites at a height of 600 km.

Only some satellites are visible above the horizon at a given time. For our 2030-era population, roughly 4,300 are above the horizon at any one time, and they cross the sky in about 13 min. For a small field of view, there may be only a few per cent chance of being affected by a streak, but the observation could be completely wasted and need to be repeated22. More serious impacts would occur on wide field survey instruments. The Zwicky Transient Facility has already seen an increase in affected images from 0.5% in late 2019 to 18% in August 202121. The 3.5-degree-wide field imager of the Vera C. Rubin Observatory nearing completion in Chile will contain at least one streak in the majority of exposures²³. Laboratory experiments using the Rubin Observatory camera detectors show that electronic crosstalk causes streaks to cascade and create additional fainter streaks; this effect can render some scientific analyses impossible because the statistics of the background sky brightness are irrevocably altered. To avoid the crosstalk problem, the satellites would need to be no brighter than seventh magnitude, fainter than the faintest stars visible to the unaided eye at the darkest sites²³.

Furthermore, as an object in space rotates, a brief bright flash or 'glint' can occur as a facet or particularly reflective component

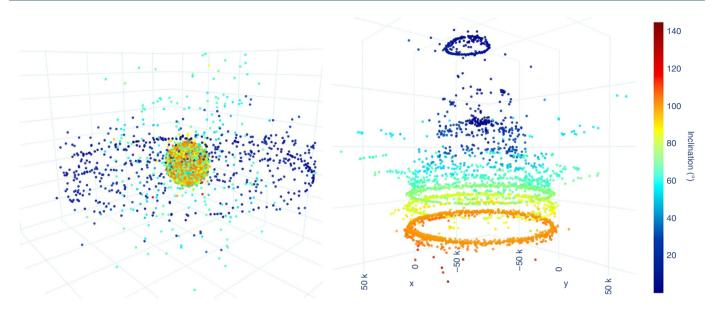


Fig. 3 | Visualization of 4,000 ASOs in various orbital neighbourhoods. Left, resident space objects in Cartesian space on 31 January 2020 at 22:00.02h υτc. Right, the same objects in angular momentum space at the same instant. In both cases, the objects are colour coded according to their orbital inclination with respect to the Earth's equatorial plane. It can be seen that the ASO population naturally segregates into rings or orbital highways, with LEO towards the bottom and GSO as a halo at the top. Dataset from ref. 46.

of the satellite briefly reflects more sunlight to an observer on the ground^{24,25}. For example, Starlink satellites have been seen to change rapidly from fainter than sixth magnitude to almost third magnitude²⁶. These extremely bright and short duration (transient) events can mimic some of the most exciting phenomena in modern astronomy. A study in 2020 identified such a flash as the sign of a gamma-ray burst at the edge of the Universe—potentially an extremely exciting discovery. However, a year later it was found that this flash was actually caused by sunlight reflecting off an old Russian Proton rocket part²⁷. We do not yet know how frequent this kind of problem will become as the LEO population grows.

When the Earth eclipses a satellite, the satellite is no longer illuminated from the perspective of an observer on Earth. (However, ASOs do emit thermal photons and so affect IR sensing even when in eclipse.) As a result, the impact of satellite constellations on astronomical observations is worst near the beginning and end of the night. However, some types of observation must be done at those times; and the fraction of the night affected depends strongly upon the height of the constellation, the geographic latitude of the observatory and the time of year^{3,21,28}. In addition, observations near twilight will see the most streaks, and that is the same time period when it is preferable to search for near-Earth objects. As a result, our 2030-era satellite population would yield fewer discoveries of near-Earth asteroids, including ones that may cross Earth's orbit. These are all factors that must be considered carefully in an environmental assessment.

Radio astronomy. Radio astronomy is affected by satellites using radio signals to relay data back and forth with ground stations and end-user antennas. Detecting faint celestial objects against this anthropogenic background can be potentially very problematic, as the emissions from satellites can easily be a trillion times louder than the astronomical targets^{3,4}. In some observations, finely detailed maps are made by combining signals from many interlinked antennas, but the noise problem affects each antenna individually, which physics dictates will always be sensitive to a broad range of directions and frequencies. Unlike optical images, the effect is not a localized streak, but a complex effect across the whole map, which can be hard to recognize and remove—it is like trying to listen to

very quiet music in a noisy room. A radio astronomy antenna is sensitive to a range of directions typically less than a degree across (the 'main beam') but also has reduced sensitivity in very different directions (the 'sidelobes'). Likewise satellite antennas emit most of their power in the main beam, but also some in sidelobes. The worst effects, which can potentially damage sensitive electronic receiver systems, are seen for an alignment between the astronomical and satellite main beams—this rules out radio observations close to GSO targets, and should be avoided even for fast-moving LEO satellites. Sidelobe-sidelobe alignments are much harder to avoid, however, as there may be tens or hundreds of LEO satellites in the sky at any one time, and they are all moving quickly across the sky. The net effect is extremely hard to calculate, but a simulation by the Square Kilometre Array project²⁹ suggests that once the mature Starlink population is in orbit, every observation in the relevant bands will take on average 70% longer.

International regulation of the use of the radio spectrum designates some protected frequency bands for radio astronomy. This approach was originally a great success. However the protected bands were chosen many decades ago when receiver systems were intrinsically narrow-band. Most modern radio astronomy is carried out with state-of-the-art broadband systems, which allow the detection of much weaker natural signals. As a consequence, protection of radio astronomy now relies on geographical radio quiet zones, which some nations provide and some do not. Where available, this zoning can protect against terrestrial interference, but not against satellite interference. When such interference was dominated by a small number of slowly moving GSO satellites, this was acceptable, but the new LEO constellations could lead to very serious issues. The new systems inevitably overlap with satellite communication bands. Furthermore, the volume manufacture and deployment of large numbers of relatively low-cost satellites is likely to increase the chance of sideband leakage into protected bands.

As for the spatial interference issue, the assignment of protected bands sets a precedent, as frequency interference is implicitly recognized as an environmental effect. Recognizing that the issues should be subject to environmental laws such as the US National Environmental Policy Act (NEPA) is the logical next step as the problems get much worse.

PERSPECTIVE NATURE ASTRONOMY




Fig. 4 | An image of the sky taken by the Dark Energy Survey camera in 2019. Although at that time there were relatively few Starlink satellites, the effect (the streaks on the image) was severe because many Starlink satellites were clumped together during the orbit-raising phase shortly after launch. Credit: CTIO/NOIRLab/NSF/AURA/DECam DELVE Survey.

Space astronomy. Some spacecraft used for astronomy are placed at very large distances from the Earth, and are not affected by LEO satellites. Many, however, like the Hubble Space Telescope, are in LEO, and can certainly suffer from streaking. Occasionally a satellite may pass relatively close by (<100 km), in which case the streak caused is an extremely bright out-of-focus stripe, obliterating a significant fraction of the image. An example is shown in Fig. 5. A recent study by S. Kruk et al. (manuscript in preparation) showed that, depending on the instrument and observational parameters being used, between 2% and 8% of Hubble Space Telescope images were affected by satellite streaks, but also that the frequency was changing with time, reflecting the growth of the LEO satellite population. Our 2030-era population indicates that by the end of the decade a third of Hubble Space Telescope images will be affected, as will future LEO-based science missions, such as the Xuntian wide field observatory being built for the Chinese Space Station.

Mitigation, damage and their costs. The international astronomical community has had multiple meetings to discuss how to address the new landscape of increasing numbers of bright LEO satellites, leading to key reports⁶⁻¹⁰. A report by the US government independent advisory body JASON was also commissioned by the National Science Foundation⁴. Astronomers have engaged with satellite companies to discuss ways to mitigate the problems. For optical astronomy, this has included ideas such as painting satellites black, changing their orbits and orientations, adding sun visors and providing detailed positions and trajectories so that observatories can avoid pointing at them. For radio astronomy, key mitigations include redirecting beams away from major observatory facilities and employing sophisticated signal filtering. However, none of these mitigations can fully avoid LEO satellite constellations harming astronomical science^{7,8,10}; launching significantly fewer satellites is the only mitigation that could do this.

The consequences of the current and proposed growth of satellite constellations have a direct cost from repeating or extending observations, wasting scientist's time and even negatively affecting their careers. Implementing mitigations will also impose significant costs, on the astronomical community (and so the taxpayer), the satellite operator companies or both. We do not attempt to assess those costs here. Instead, we point out that this is a classic example of environmental damage, externalizing true costs. To give an example, one significant conclusion from the Observations Working Group of the Satellite Constellations 2 Workshop (SATCON2) held in 20218 was the need to establish a coordinated




Fig. 5 | An observation made using the Hubble Space Telescope in November 2020. It seems likely that the streak was made by Starlink 1619, only a few kilometres above Hubble at the time, thus creating a wide out-of-focus trail. Image credit: Mikulski Archive for Space Telescopes (MAST). Science PI: Simon Porter.

satellite observation hub under the umbrella of a larger International Astronomical Union Centre for the Protection of the Dark and Quiet Sky from Satellite Constellation Interference³⁰. Such a long-term mitigation activity will require significant sustained resources.

We note that the US Federal Communications Commission order under current legal discussion has, quite correctly, encouraged SpaceX to continue engagement with the astronomical community. However, these productive collaborations ought to proceed within the context and guidance of environmental assessment.

Impact on public access to the sky

A more complete discussion of this topic can be found in the Community Engagement Working Group report from SATCON2°, but it is worth restating the main points here.

Public access to the stars. Resolution B5 of the International Astronomical Union asserts that '[a]n unpolluted night sky that allows the enjoyment and contemplation of the firmament should be considered a fundamental socio-cultural and environmental right"³¹.

A greatly increased number of satellites could significantly alter our whole perception of the night sky in the long term, appearing as 'fake stars'; under our model 2030-era population, the number of visible fake stars could well rival the number of visible real stars^{3,28}. They will be towards the fainter end of what one can see with the unaided eye, affecting the remaining uncontaminated places to observe the sky in particular, for the whole night (depending on seasons and latitudes). Even so, a significant number of satellites at the margins of visibility may create an unsettling effect of constant wriggling and squirming.

In addition, for many Indigenous people, the night sky is an active and vital part of culture, storytelling and inheritance from one generation to another. It is reasonable to claim that access to the night sky environment, including unobstructed views of the stars, could be considered a basic human right for all people. Satellites will also significantly affect amateur astronomy and citizen science, which have become relevant particularly in recent years as an integral part of scientific exploration. For a typical 7° binocular field of view, taking our model 2030-era population, around eight satellites will be visible everywhere you look and they will typically be the brightest objects in the field of view. They will move across the field of view in about 10 s, continuously being replaced by new ones. Meanwhile, many amateur astrophotographers will suffer the same problem as professional astronomers—streaks in most of their images.

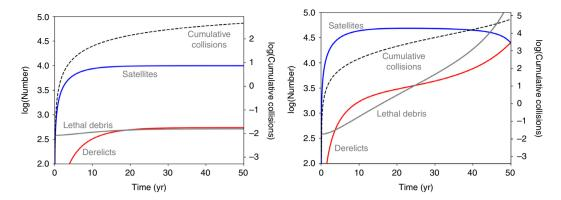


Fig. 6 | The evolution of the satellite population, debris population and cumulative collisions for scenarios at a height of 600 km with frequent de-orbiting. a, 2,000 launches per year aimed at a stable population of 10,000 satellites. **b**, 10,000 launches per year aimed at a population of 40,000 satellites. Calculations made using the JASON model⁴, and the same parameters as those in fig. 20 of ref. ⁴.

Collision impacts on space operations

Growth of space debris. The space community loosely divides objects in space into 'active satellites', 'dead and leftovers' such as derelict satellites and rocket stages, and 'debris' resulting from fragmentations, explosions and collisions. As described above, debris can in turn be divided into tracked debris, down to 10 cm size, and smaller untracked debris, which can only be estimated. The number of debris objects grows faster with time than the leftover population, and specific events such as the Iridium–Kosmos collision in 2009, and antisatellite weapons tests similar to those conducted in recent years by China (2007), the United States (2008), India (2019), and Russia (2019, 2021), can cause large leaps (Fig. 1).

One concern arising from these trends is that certain orbital highways will exceed their carrying capacity, rendering them unusable. This saturation would manifest when our decisions and actions can no longer prevent the loss, disruption or degradation of space operations, services and activities. When we launch dozens of satellites every few weeks, we remove the environment's ability to inform us of the unintended consequences of our actions and we cannot predict what the dynamic equilibrium state actually is. To wit, it clouds our decision intelligence.

Classifying collisions. We can roughly classify collisions into minor, disabling, and disrupting or lethal. Anything 1 mm in size or larger can cause minor damage, such as perforating a solar array. This can include natural micrometeoroids as well as satellite debris. A piece of debris 10 cm in size will have a mass of about 1 kg, and if it is moving at 10 km s⁻¹ (typical for relative velocities in LEO), it can completely destroy an active satellite⁴. Between these extremes, a 1 cm piece of debris is capable of disabling an active satellite⁴. Note that pieces as small as 1 cm are not tracked at present, and even very small pieces of debris or micrometeoroids can cause damage—as seen in the recent case of an impact on the Canadian robotic arm of the International Space Station.

Risk of disruptive (lethal) collisions. Without avoidance methods, the current debris density means there will be, on average, one collision per satellite every 50 years in LEO with a piece of debris that is 10 cm or larger in size⁴. However, large objects are tracked and orbital elements made publicly available, so potential collisions can be predicted and actively avoided. 'Conjunctions', where one satellite passes within a few kilometres of another, happen many times every year, but so far only one major accidental collision has taken place. The presence of large constellations will increasingly put any avoidance manoeuvring system under severe stress, with some close calls summarized and analysed in refs. ^{3,4}.

Risk of disabling collisions. Calculating the likelihood of disabling damage by debris with sizes >1 cm to active satellites is a complex problem requiring many physical variables. Note that disabling a satellite leaves an uncontrolled derelict that may then be a danger to other spacecraft. Simplified modelling of the possible future is given in the recent comprehensive JASON report⁴. This includes allowance for continually de-orbiting satellites at the end of an assumed 5 yr lifetime. For a target population of 10,000 active satellites, debris grows only slowly, but we can expect about 300 disabling collisions within the next 30 years (Fig. 6a). For a target population of 40,000 satellites, debris growth is dramatic and there will be hundreds of disabling collisions within a few years (Fig. 6b). After a few decades, it is likely that satellites will be disabled faster than they are launched. These calculations were performed by JASON⁴ for a Starlink population, and a similar calculation was carried out for the OneWeb constellation at 1,200 km. The results were subtly different but equally disturbing.

Further modelling³² looked more specifically at the collision rate likely in the de-orbiting zone, and found that even with the current debris density, each Starlink satellite has a roughly 50% chance of a collision each year from untracked debris. This collision probability would rise dramatically with any increase in debris.

Brief statements on other potential impacts

Atmospheric pollution. Atmospheric effects are discussed by Boley and Byers³². All rocket launches result in emissions with negative impacts on the atmosphere, including CO₂, NO_x, soot and H₂O in the mesosphere. So far these are minor contributors to the global budget, but the huge number of launches required to build and maintain constellations of thousands of satellites will increase pollution by a large factor. Future rocket types may also deposit other materials that could increase global warming directly in the stratosphere. Re-entering satellites and debris also deposit fine particulates during burn-up. In particular, aluminium will be deposited at a rate that exceeds that from naturally entering micrometeoroids, and may have an effect on the Earth's albedo. Ongoing climate change may also alter the thermospheric density enough to significantly increase orbital decay lifetimes in LEO³³.

Ground and airspace collision. It is unlikely that all de-orbited satellites will burn up completely, or that all surviving rocket parts (including unspent fuel) will be successfully dumped in the ocean, so damage to property and even life will be an increasing risk. Disposing of satellite remnants in a marine environment has environmental risk, which has been successfully challenged in the past^{34,35}. The risk to life and impact on the environment is non-trivial. Based on the re-entries expected from a population of

PERSPECTIVE NATURE ASTRONOMY

16,000 satellites in LEO, a recent study³⁶ estimated that the probability of casualties on the ground would rise to 0.25 per year by 2030. The same study found a 1 in 450 chance of an aircraft being struck each year, but with some 300 passengers per aircraft, that could yield 0.6 casualties per year in the worst case. A possible population of 100,000 satellites increases the casualty rate by many times—the first aircraft strike or ground casualty is only a matter of time.

Animal and plant ecosystems. Numerous animal species ranging from insects to mammals to birds are known to orient themselves during migration and foraging activities using the stars and the Milky Way^{37–40}. Roughly 40% of bird species migrate, and roughly 80% of those migrating species migrate at night, many of them using the stars to navigate^{41,42}. Although we cannot yet know whether those species will be sensitive to many additional 'stars' appearing to move rapidly across the sky, reasonable predictions of potentially significant harm are already appearing in the scientific literature⁴³. It is also possible that integrated sky brightness may increase significantly, with further disruption to some species and ecosystems—see Bio-Environment report within ref. ⁷ and also ref. ⁴⁴.

Space weather issues. Activity from the Sun, called space weather, has dramatically affected satellites in the past. Charged particles are ejected from the Sun at high speeds during solar storms, and these charged particles can have negative effects on the on-board electronics in satellites, causing them to temporarily shut down in a 'safe mode' until a reset command can be issued from the ground. Satellites can even have their electronics overloaded and be permanently disabled. With the huge increase in the number of satellites and the increased collision risk, active collision avoidance by many satellites will be frequent. If satellites are disabled, even temporarily, they will lose the ability to manoeuvre around hazards and the collision risk will increase dramatically every time a satellite enters 'safe mode' or is disabled. The frequency and intensity of solar storms varies in an 11 yr cycle and the next solar maximum, when solar activity will be at its peak, is predicted to be in 2024–2025. The population of satellites by then is expected to be several times higher than it is today, and it is worth noting that a relatively minor geomagnetic storm resulted in an unexpected descent and burn-up of 40 Starlink satellites in February 2022⁴⁵.

Conclusion

We have laid out the argument for the urgent need for orbital space to be considered part of the human environment. Adequately addressing the problems detailed above will require a holistic approach that treats orbital space as part of the environment, and worthy of environmental protection through existing and new policies, rules and regulations at national and international levels. We urge decision makers and policymakers to consider the environmental impacts of all aspects of satellite constellations, including launch, operation and de-orbit, and to work with all stakeholders to co-create a shared, ethical, sustainable approach to space.

Data availability

The datasets and Jupyter notebooks used in the construction of Figs. 1, 2 and 6 are available via GitHub at https://github.com/andyxerxes/Space-environment-paper. The datasets used for Fig. 3 are available at https://doi.org/10.18738/T8/LHX5KM.

Received: 1 March 2022; Accepted: 11 March 2022; Published online: 22 April 2022

References

 Lawrence, A. Brief of Professor A. Lawrence as Amicus Curiae, USCA Case #21-1123 Document No. 1910216 (US Court of Appeal, 2021); https://andyxlastro.me/losing-the-sky-resources/

- Miraux, L. Environmental limits to the space sector's growth. Sci. Total Environ. 806, 150862 (2021).
- 3. Lawrence, A. Losing The Sky (Photon Productions, 2020).
- Long, G. The Impact of Large Constellations of Satellites Document No. JSR-20-2H (JASON Programme Office, Mitre Corporation, 2021); https://www.nsf.gov/news/special_reports/jasonreportconstellations/
- Rwanda files at ITU for nearly 330,000 satellites. SpaceWatch Africa (22 October 2021); https://spacewatch.global/2021/10/ rwanda-files-at-itu-for-nearly-330000-satellites
- Walker, C. et al. Impact of satellite constellations on optical astronomy and recommendations towards mitigations. Bull. Am. Astron. Soc. 52, 0206 (2020).
- Hall, J. et al. Executive Summary. In Report of the SATCON2 Workshop, 12–16 July 2021 (AAS, 2021); https://doi.org/10.3847/25c2cfeb.4554c01f
- Rawls, M. L. et al. Observations Working Group Report. In Report of the SATCON2 Workshop, 12–16 July 2021 (AAS, 2021); https://baas.aas.org/ pub/004iuwwu
- Venkatesan, A. Community Engagement Working Group Report. In Report of the SATCON2 Workshop, 12–16 July 2021 (AAS, 2021); https://baas.aas.org/ pub/enwrps6k
- Walker, C. et al. Dark and Quiet Skies for Science and Society: Report and Recommendations (UN Office for Outer Space Affairs, 2021); https://noirlab.edu/public/products/techdocs/techdoc021/
- Walker, C. & Benvenuti, P. (eds) Dark and Quiet Skies II for Science and Society (UN Office for Outer Space Affairs, 2022); https://noirlab.edu/public/ products/techdocs/techdoc051
- McDowell, J. General Catalog of Artificial Space Objects Release 1.2.3. (2020); https://planet4589.org/space/gcat
- Space Debris by the Numbers (ESA, 2022); https://www.esa.int/Safety_ Security/Space_Debris/Space_debris_by_the_numbers
- Orbital Debris Mitigation Standard Practices (NASA Orbital Debris Program Office, 2019); https://orbitaldebris.jsc.nasa.gov/library/usg_orbital_debris_ mitigation_standard_practices_november_2019.pdf
- 15. Treaty on Principles Governing the Activities of States in the Exploration and Use of Outer Space, Including the Moon and Other Celestial Bodies (UN Office for Outer Space Afffairs, 1967); https://www.unoosa.org/oosa/en/ourwork/ spacelaw/treaties/outerspacetreaty.html
- Convention on International Liability for Damage Caused by Space Objects
 (UN Office for Outer Space Affairs, 1972); https://www.unoosa.org/oosa/en/ourwork/ spacelaw/treaties/liability-convention.html
- Jah, M. Discovering the interconnection between Heaven and Earth. Aerospace America (May 2021); https://aerospaceamerica.aiaa.org/ departments/ discovering-the-interconnection-between-heaven-and-earth/
- Jah, M. Where to find fresh talent for the space tracking field. Aerospace America (July/August 2021); https://aerospaceamerica.aiaa.org/departments/ where-to-find-fresh-talent-for-the-space-tracking-field/
- G7 Nations Commit to the Safe and Sustainable Use of Space (UK Space Agency, 2021); https://www.gov.uk/government/news/g7-nations-committo-the-safe-and-sustainable-use-of-space
- Space Sustainability Rating (World Economic Forum, 2021); https://espace. epfl.ch/research/space-sustainability-rating
- Mroz, P. et al. Impact of the Starlink satellites on the Zwicky Transient Facility Survey observations. Astrophys. J. Lett. 924, L30 (2022).
- Bassa, C. G., Hainaut, O. R. & Galadi-Enriquez, D. Analytical simulations of the effect of satellite constellations on optical and near-infrared observations. *Astron. Astrophys.* 657, A75 (2021).
- Tyson, J. A. et al. Mitigation of LEO satellite brightness and trail effects on the Rubin Observatory LSST. Astron. J. 160, 226 (2020).
- Feuge-Miller, B. et al. ASTRIANet Data for: Python Computational Inference from Structure (PyCIS). Texas Data Repository https://doi.org/10.18738/T8/ GV0ASD (2021).
- Kucharski, D. et al. Full attitude state reconstruction of tumbling space debris TOPEX/Poseidon via light-curve inversion with Quanta photogrammetry. Acta Astronaut. 187, 115–122 (2021).
- Mallama, A. The brightness of VisorSat design Starlink satellites. Preprint at https://arxiv.org/abs/2101.00374 (2021).
- Michalowoski, M. J. et al. GN-z11 flash was a signal from a man-made satellite not a gamma-ray burst at redshift 11. *Nat. Astron.* 5, 995–997 (2021).
- Lawler, S. M., Boley, A. C. & Rein, H. Visibility predictions for near-future satellite megaconstellations: latitudes near 50 degrees will suffer the worst light pollution. Astron. J. 163, 21 (2022).
- SKAO needs corrective measures from satellite 'mega-constellation' operators to minimise impact on its telescopes. SKAO (7 October 2020); https://go. nature.com/381Fn3k
- Selection of new IAU Centre for the Protection of the Dark and Quiet Sky from Satellite Constellation Interference. IAU (3 February 2022); https://iau. org/news/pressreleases/detail/iau2201
- IAU Resolution B5 In Defence of the Night Sky and the Right to Starlight (IAU, 2009); https://www.iau.org/static/resolutions/IAU2009_English.pdf

- 32. Boley, A. B. & Byers, M. Satellite mega-constellations create risks in low Earth orbit, the atmosphere, and on Earth. Sci. Rep. 11, 10642 (2021).
- Brown, M. K., Lewis, H. G., Kavanagh, A. J. & Cnossen, I. Future decreases in thermospheric neutral density in low Earth orbit due to carbon dioxide emissions. J. Geophys. Res. Atmos. 26, e34589 (2021).
- Woodward, C. High-seas launch worries islanders. Christian Science Monitor (22 September 1999); https://www.csmonitor.com/1999/0922/p5s1.html
- Weber, B. Inuit angered by Russian rocket splashdown in the Arctic. Globe and Mail (3 June 2016); https://www.theglobeandmail.com/news/national/ inuit- angered-by-russian-rocket-splashdown-in-the-arctic/article30273826/
- Ailor, W. H. Large Constellation Disposal Hazards (Center for Space Policy and Strategy, The Aerospace Corporation, January 2020), https:// aerospaceamerica.aiaa.org/features/dodging-debris/
- Dacke, M., Baird, E., el Jundi, B., Warrant, E. J. & Byrne, M. How dung beetles steer straight. Annu. Rev. Entomol. 66, 243–256 (2021).
- Mouritsen, H. & Larsen, O. N. Migrating songbirds tested in computer-controlled Emlen funnels use stellar cues for a time-independent compass. *J. Exp. Biol.* 204, 3855–3865 (2001).
- Emlen, S. T. Celestial rotation: its importance in the development of migratory orientation. *Science* 170, 1198–1201 (1970).
- Mauck, B., Gläser, N., Schlosser, W. & Dehnhardt, G. Harbour seals (*Phoca vitulina*) can steer by the stars. *Anim. Cogn.* 11, 715–718 (2008).
- Sjoberg, S. & Muheim, R. A new view on an old debate: type of cue-conflict manipulation and availability of stars can explain the discrepancies between cue-calibration experiments with migratory songbirds. Front. Behav. Neurosci. 10, 29 (2016).
- 42. Rich, C. & Longcore, T. (eds) Ecological Consequences of Artificial Night Lighting (Island, 2006).
- Lintott, C. & Lintott, P. Satellite megaclusters could fox night-time migrations. Nature 586, 674 (2020).
- Brown, T. M. Using light to tell the time of day: sensory coding in the mammalian circadian visual network. *J. Exp. Biol.* 219, 1779–1792 (2016).
- 45. Phillips, T. The Starlink incident. Space Weather Archive (9 February 2022); https://spaceweatherarchive.com/2022/02/09/ the-starlink-incident

- Nair, V. Statistical families of the trackable Earth-orbiting anthropogenic space object population in their specific orbital angular momentum space version 2. Texas Data Repository https://doi.org/10.18738/T8/LHX5KM (2021).
- 47. IADC Space Debris Mitigation Guidelines Revision 2 (Inter-Agency Space Debris Coordination Committee, 2020); https://go.nature.com/3jXqb9P
- Report of the United Nations Committee on the Peaceful Uses of Outer Space A/74/20, para 163, Annex II (UN COPUOS, 2019); https://go.nature. com/3xDqtuF

Acknowledgements

We are grateful to H. G. Lewis at the University of Southampton for providing a dataset of orbital elements of simulated debris from the recent C1408 ASAT event, as well as for general discussions on the topic of space environmentalism. Many other colleagues have contributed indirectly to this Perspective through comments on the open document during August 2021 in preparation for the Amicus Brief, and general discussions at astronomical meetings during 2020 and 2021 at which the issue of the impact of constellations was discussed.

Author contributions

The Perspective was conceived, initiated and led by A.L. The initial draft was written by A.L. in collaboration with M.L.R. and M.J., who also wrote major parts of the text. All other authors contributed significant text or key technical or scientific points.

Competing interests

The authors declare no competing interests.

Additional information

Correspondence should be addressed to Andy Lawrence.

Reprints and permissions information is available at www.nature.com/reprints.

Publisher's note Springer Nature remains neutral with regard to jurisdictional claims in published maps and institutional affiliations.

© Springer Nature Limited 2022